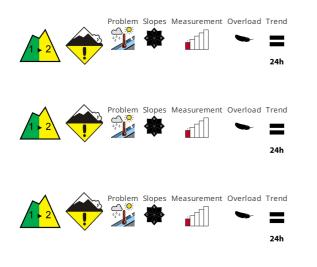
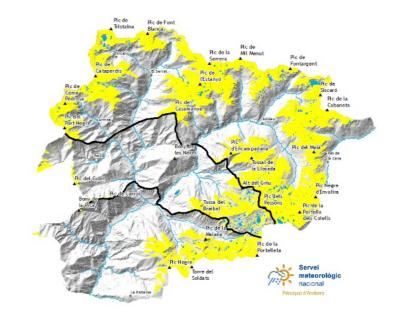
## BUTLLETÍ DEL PERILL D'ALLAUS DEL PRINCIPAT D'ANDORRA



Prepared on 20/05/2024 16:00 Next update 21/05/2024 at 16 am





### **SNOW QUALITY**

As a consequence of the precipitation small and, in isolated cases, medium-sized moist avalanches are possible. Slides can occur on steep grassy slopes.

#### STABILITY OF THE SNOW MANTLE

The surface of the snowpack will freeze to form a strong crust.

### **OFF-PISTE SNOW COVER THICKNESSES**

North zone	Snow th	ickness		Ce	nter area	Snow th	ickness	kness		uth zone	Snow thickness		
Snowpack	1500m	2000m	2500m	Sn	owpack	1500m	2000m	2500m	Sn	owpack	1500m	2000m	2500m
N 2200 m	0 cm	40 cm	150 cm	Ν	2200 m	0 cm	40 cm	100 cm	N	2200 m	0 cm	20 cm	80 cm
S 2400 m	0 cm	0 cm	40 cm	S	2700 m	0 cm	0 cm	30 cm	S	2700 m	0 cm	0 cm	10 cm







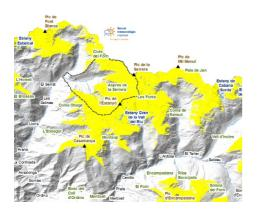
Govern d'Andorra

Aquest butlletí ha estat elaborat seguint les normes i recomanacions de l'European Avalanche Warning Services, del qual el Servei meteorològic Nacional n'és membre

## BUTLLETÍ DEL PERILL D'ALLAUS DEL PRINCIPAT D'ANDORRA

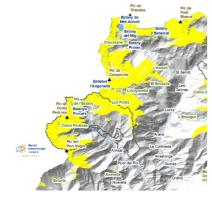


# Detailed information for protected areas



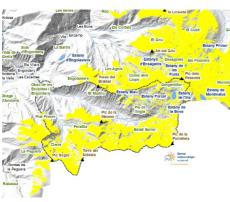
#### **SORTENY**

You can only ski above the forest line. The drop in temperatures in recent days has allowed the snow to harden and make it more skiable. Even so, we will have to make long approaches on foot.



#### COMAPEDROSA

We will have to avoid driving under the rocky walls due to the danger of avalanches of wet snow or falling blocks of snow from the higher parts. Despite the snowfall, the snow is concentrated in the higher parts and on the steep northern slopes.



#### MADRIU-PERAFITA-CLAROR

At higher elevations there are significant accumulations, but the snow has retreated to the valley floors and below the forest line. The conditions are similar everywhere, with the snow concentrated above 2,200 meters and in the vicinity of the ski resorts, which facilitate the approaches.







### Govern d'Andorra

Aquest butlletí ha estat elaborat seguint les normes i recomanacions de l'European Avalanche Warning Services, del qual el Servei meteorològic Nacional n'és membre

## BUTLLETÍ DEL PERILL D'ALLAUS DEL PRINCIPAT D'ANDORRA



### Thick snow in recent days (last 24 hours measured at 06:00 UTC)

	16/05/2024	17/05/2024	18/05/2024	19/05/2024
Aixàs	0 cm	0 cm	0 cm	0 cm
Engolasters - FEDA	0 cm	0 cm	0 cm	1 cm
Ransol - FEDA	0 cm	0 cm	0 cm	0 cm
Fontverd	0 cm	0 cm	0 cm	0 cm
Setúria	0 cm	2 cm	0 cm	0 cm
Bony de les Neres	0 cm	6 cm	0 cm	0 cm
Grau Roig - FEDA	0 cm	1 cm	1 cm	0 cm
Sorteny	0 cm	6 cm	52 cm	0 cm
Coll Pa	0 cm	6 cm	0 cm	4 cm
Perafita	0 cm	5 cm	0 cm	1 cm
La Solana	0 cm	8 cm	0 cm	5 cm
Les Fonts d'Arinsal	0 cm	7 cm	0 cm	5 cm







Govern d'Andorra

Aquest butlletí ha estat elaborat seguint les normes i recomanacions de l'European Avalanche Warning Services, del qual el Servei meteorològic Nacional n'és membre